Drainage with Answers

Question 1.

Which of the following state is not drained by River Ganga:

- (a) Bihar
- (b) West Bengal
- (c) Uttar Pradesh
- (d) Punjab

▼ Answer

Answer: (d) Punjab

Because in this region this river does not flow. Since this area is not drained by river Ganga.

Question 2.

What are the characteristics of a river?(i) Rivers are fast moving water bodies (ii) River originate from glacier, springs, lake etc.(iii) Rivers are slow moving mass of the ice and slow. (iv) Rivers are used for irrigation, navigation, generation of hydropower etc.(a) (i), (ii) and (iii)

(b) (i), (ii) and (iv)
(c) All (i), (ii), (iii) and (iv)
(d) Only (iii)

▼ Answer

Answer: (b) (i), (ii) and (iv) Because a river has all such characteristics as mention in option.

Question 3. The river Narmada originate from: (a) Amarkantak (b) Satpura

- (c) Ice slope of Western Ghats
- (d) Brahamagir

Answer

Answer: (a) Amarkantak b, c, d are other geographic aspects.

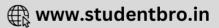
Question 4.

Which one of the following describes the drainage patterns resembling the branches of a tree:

(a) Radial

(b) Dendritic





(c) Centrifugal

(d) Trellis

▼ Answer

Answer: (d) Trellis Drainage pattern a, b and c has other geographical features.

Question 5.

In which of the following states is the Wular lake located:

- (a) Rajasthan
- (b) Uttar Pradesh
- (c) Punjab
- (d) Jammu and Kashmir

▼ Answer

Answer: (d) Jammu and Kashmir Most of fresh water lakes are originated from mountain region. Hence d is correct option.

Question 6.

Which one of the following lakes is a salt water lake?

(a) Sambhar

(b) Wular

- (c) Dal
- (d) Gobmd Sagar

▼ Answer

Answer: (a) Sambhar b and c are fresh water lakes and d is man-made lake.

Question 7.

Which one of the following is the longest river of the Peninsular India:

(a) Narmada

(b) Godavari

(c) Krishna

(d) Mahanadi

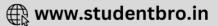
▼ Answer

Answer: (b) Godavari Because it has largest drainage basin compare to other peninsular river. It is also known as Deccan Ganga.

Question 8. Name the place where river indus emerge: (a) Peshawar

Get More Learning Materials Here :





(b) Amarkantak

(c) Attock

(d) Mansarowar

▼ Answer

Answer: (c) Attock

Is correct answer, other are irrelevant regarding to the origin / emergence of river Indus.

Question 9.

Ganga enters Bangladesh at: (a) Farakka (b) Meghalaya (c) Assam (d) All are incorrect

▼ Answer

Answer: (a) Farakka Is correct.

Question 10. The length of river Ganga is: (a) 2525 km (b) 2500 km (c) 2575 km (d) 2615 km

▼ Answer

Answer: (a) 2525 km It is the total drainage basin/length of river Ganga.

Question 11. The largest river of peninsular India is: (a) Tapi (b) Mahanadi (c) Godavari (d) Krishna


▼ Answer

Answer: (c) Godavari It is also known as Deccan Ganga (Dakshin Ganga).

Question 12. Largest fresh water lake found in India at: (a) Jammu & Kashmir

Get More Learning Materials Here :





- (b) Malwa Plateau
- (c) Plain areas
- (d) Near oceans

▼ Answer

Answer: (a) Jammu & Kashmir Because most of the fresh water lakes are found in Himalayan region and J&K is also the part of this region.

Question 13. Which of the following two rivers form estuaries: (a) Krishna and Kaveri (b) Godavari and Tapi (c) Narmada and Tapi (d) Godavari and Tapi

▼ Answer

Answer: (c) Narmada and Tapi Narmada and Tapi, these two rivers do not form delta while entering the sea. Other rivers have other characteristic.

Write true (T) or false (F)

1. The name of the place where the river Indus emergen out of the mountains to the plain is called Vishnu.

▼ Answer

Answer: False

2. The salting is the largest tributary of the Indus.

▼ Answer

Answer: True

3. The Chenab is the main tributary of the Godavari.

▼ Answer

Answer: False

4. The total length of the river Indus is 2900 km.

▼ Answer



Answer: True

5. The Alaknanda and the Bhagirathi join each other at Dev Prayag.

- Answer
- Answer: True

6. The longest tributary of the Ganga flowing through the Northern Plain is Saraswati.

▼ Answer

Answer: False

- 7. The Ganga entire Bangladesh at Farakka.
- ▼ Answer

Answer: True

- 8. The total length of the river Ganga is 2600 km.
- ▼ Answer

Answer: False

9. The total length of the river Narmada is 1500 km.

Answer

Answer: True

10. The largest river of the peninsular India is the Krishna.

▼ Answer

Answer: False

- 11. The total length of the river Godavari is 1600 km.
- Answer

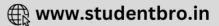
Answer: False

12. The other name of Godavari is Dakshin Ganga.

Answer

Get More Learning Materials Here :





Answer: True

- 13. The length of the river Mahanadi is 860 km.
- ▼ Answer
- Answer: True
- 14. The length of river Krishna is 1500 km.
- ▼ Answer

Answer: False

- 15. The largest fresh water lake of India is Wular lake.
- ▼ Answer

Answer: False

- 16. Mithankol is situated in Afghanistan.
- ▼ Answer

Answer: False

- 17. In Bangladesh river Ganga is known as Meghna.
- ▼ Answer

Answer: True

- 18. Sambhar Lake is in Rajasthan.
- ▼ Answer

Answer: True

- 19. Chilka lake is in Assam.
- Answer

Answer: False

- 20. Guru Gobind Sagar is a man-made lake.
- Answer

Get More Learning Materials Here : 📕



Answer: True

Match the following

1.

Column A	Column B
(a) River Ganga enters Bangaldesh	1. Kashmir
(b) Dal and Wular lakes are in	2. Andhra Pradesh
(c) Killeru lake is in	3. Jaisalmer
(d) Gadisagr lake is in	4. Rajasthan
(e) Sambhar lake is in	5. at Palma

Answer

Answer:

Column A	Column B
(a) River Ganga enters Bangaldesh	5. at Palma
(b) Dal and Wular lakes are in	1.Kashmir
(c) Killeru lake is in	2. Andhra Pradesh
(d) Gadisagr lake is in	3. Jaisalmer
(e) Sambhar lake is in	4. Rajasthan

2.

Column I	Column II	Column III
1. The river Indus rises in	(a) Baltistan and	(A) Bhagirathi
2. The Indus flows through	(b) are called	(B) Lake Mansarowai
3. The headwater fo the Ganga	(c) longer than	(C) in the Himalaya
4. The given Yamuna rise from the	(d) Tibet, near	(D) Gilgit
5. The Brahmaputra river is slightly	(e) Yamunotri Glacier	(E) the Indus

Answer

Answer:

Column I	Column II	Column III
1. The river Indus rises in	(d) Tibet, near	(B) Lake Mansarowai

2. The Indus flows through (a) Baltistan and		(D) Gilgit
3. The headwater fo the Ganga	(b) are called	(A) Bhagirathi
4. The given Yamuna rise from the	(e) Yamunotri Glacier	(C) in the Himalaya
5. The Brahmaputra river is slightly	(c) longer than	(E) the Indus

Fill in the blanks

- 1. Brahmaputra is known as the Tsangpo in Tibet and in Bangladesh.
- ▼ Answer

Answer: Jamuna

- 2. The main water divide in Peninsula rIndia is formed by the
- ▼ Answer

Answer: Western ghats

- 3. The Narmada river rises in the hills in Madhya Pradesh.
- ▼ Answer

Answer: Amarkantak lake

- 4. The basin covers parts of Madhya Pradesh and Gujarat.
- Answer

Answer: Narmada

5. The river rises in the Satpura range, in the Betul district of Madhya Pradesh.

Answer

Answer: Tapi


6. The is the largest Peninsular river.

Answer

Answer: Godavari

Get More Learning Materials Here : 📕





7. The river rises in the highlands of Chattisgarh.

▼ Answer

Answer: Mahanadi

8. The length of the Mahanadi river is km.

▼ Answer

Answer: 860

9. Most of the fresh water lakes are in the region.

▼ Answer

Answer: Himalayan

10. are of great value to human beings.

▼ Answer

Answer: Lakes

Get More Learning Materials Here : 📕



